219 ACRES **TURNER COUNTY LAND**

- MONDAY, APRIL 25TH AT 10:30AM

HARRIET HYBERTSON ESTATE OWNER

"We Sell The Earth And Everything On It!" 800.251.3111 | Marion, SD | WiemanAuction.com Wieman Land & Auction Inc., 44628 SD HWY 44, Marion SD 57043



219 ACRES OF TURNER COUNTY LAND AT AUCTION

To settle the Harriet Hybertson Estate, we will offer the following land at public auction on:

MONDAY APRIL 25TH 10:30 AM

Note: Both tracts will be sold at the Tract 1 location.

TRACT 1: 72 Acres – Centerville Township

Property Location: From the 4 way stop in Viborg, SD go 2 mile south on SD 19 and 2 ¼ miles east on 293rd St. Property is located on the north side of the road.

LEGAL: E2 SW4 less West 7.90 acres of Section 7-96-52, Turner County, SD.

- The FSA shows this tract has 61.93 acres tillable with a powerful soil rating of 81.4. The balance of the land is a large slough/wetland area in the NE corner.
- 2021 RE taxes payable in 2022 are \$1,409.86
- Property is in the Viborg Hurley School District 60-6

TRACT 2: 147 Acres - Turner Township

Property Location: From the 4 way stop in Viborg, SD go 7 miles east on 291st St. and 1 ½ miles north on 463rd Ave. From Davis, SD go 2 miles east on US18 and 4 miles south on 463rd Ave. Property is located on the east side of the road.

LEGAL: NW4 of Section 25-97-52, Turner County, SD.

- The FSA shows this tract has 127.94 acres tillable with a soil rating of 69. The balance of the land is river, trees, native grassland, & roadways.
- 2021 RE taxes payable in 2022 are \$2,952.64
- Property is in the Centerville School District 60-1

TERMS: Cash Sale with a 10% non-refundable down payment on sale day and the balance on or before June 10, 2022. A personal representatives deed will be provided. Title insurance will be utilized with the cost of Owner's Policy split 50/50 between buyer and seller. Buyer will receive landlord's possession at closing. Sold subject to the 2022 cash rent lease. Seller will pay the 2021 RE taxes due in 2022. Buyer responsible for all 2022 taxes due in 2023. Closing to be held at Gary Ward Law Office with closing fee split 50/50 between the buyer and seller. Sold subject to confirmation of the personal representative and any easement of record. Wieman Land & Auction Co., Inc. is representing the seller in this transaction.

For an information packet, go to www.wiemanauction.com. We invite you to view these parcels at your convenience. **NOTE:** Auction will be held on the land at the Tract 1 location, southeast of Viborg, SD. Come prepared to buy!

HARRIET HYBERTSON ESTATE – OWNER The First National Bank in Sioux Falls – Personal Representative

Wieman Land & Auction Co., Inc. Marion SD 800-251-3111 Auctioneers/RE Brokers www.wiemanauction.com Gary Ward Closing Attorney Viborg, SD 605-326-5282

Turner County, South Dakota



Common Land Unit

Tract Boundary
PLSS

2022 Program Year
Map Created February 09, 2022

Farm **139**

Wetland Determination Identifiers

Restricted Use

Cropland

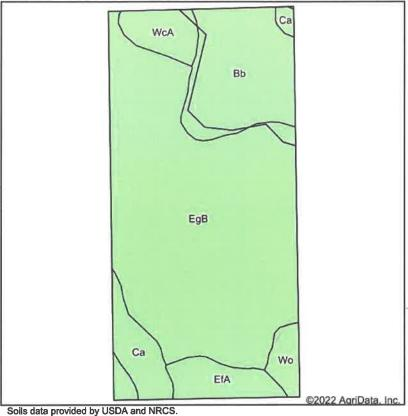
Limited Restrictions

Exempt from Conservation Compliance Provisions

7-96N-52W-Turner

United States Department of Agriculture (USDA) Farm Service Agency (FSA) maps are for FSA Program administration only. This map does not represent a legal survey or reflect actual ownership; rather it depicts the information provided directly from the producer and/or National Agricultural Imagery Program (NAIP) imagery. The producer accepts the data 'as is' and assumes all risks associated with its use. USDA-FSA assumes no responsibility for actual or consequential damage incurred as a result of any user's reliance on this data outside FSA Programs. Wetland identifiers do not represent the size, shape, or specific determination of the area. Refer to your original determination (CPA-026 and attached maps) for exact boundaries and determinations or contact USDA Natural Resources Conservation Service (NRCS).

Soils Map





State: South Dakota

County: Turner
Location: 7-96N-52W
Township: Centerville

Acres: **74.41**Date: **3/25/2022**

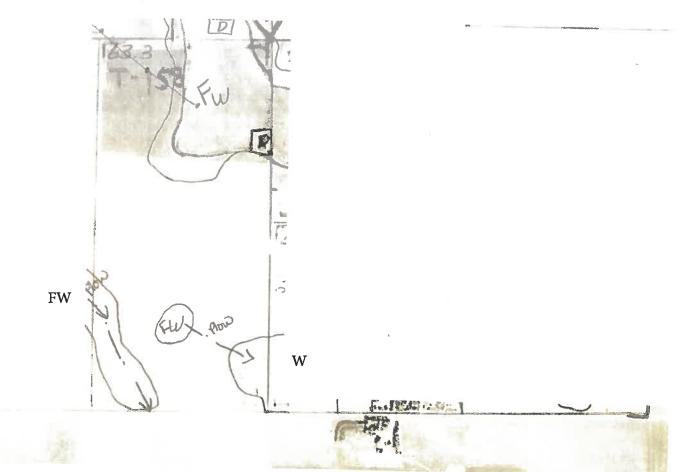






Area	Area Symbol: SD125, Soil Area Version: 23							
Code	Soil Description ·	Acres	Percent of field	Non-Irr Class *c	Productivity Index			
EgB	Egan-Wentworth complex, 2 to 6 percent slopes	47.85	64.3%	lle	84			
Bb	Baltic silty clay loam, ponded	12.65	17.0%	VIIIw	10			
EfA	Egan-Trent silty clay loams, 0 to 2 percent slopes	4.48	6.0%	Is	92			
Ca	Chancellor silty clay loam, 0 to 2 percent slopes, frequently flooded	4.24	5.7%	llw	81			
WcA	Wentworth-Chancellor-Wakonda silty clay loams, 0 to 2 percent slopes	3.31	4.4%	lw	86			
Wo	Worthing silty clay loam, 0 to 1 percent slopes	1.88	2.5%	Vw	30			
		2.99	70.5					

^{*}c: Using Capabilities Class Dominant Condition Aggregation Method



FARM: 139

South Dakota

U.S. Department of Agriculture

Prepared: 3/7/22 4:16 PM

Turner

Farm Service Agency

Crop Year: 2022

Report ID: FSA-156EZ

Abbreviated 156 Farm Record

Page: 1 of 2

DISCLAIMER: This is data extracted from the web farm database. Because of potential messaging failures in MIDAS, this data is not guaranteed to be an accurate and complete representation of data contained in the MIDAS system, which is the system of record for Farm Records.

Operator Name

Farm Identifier

BJERKAAS, BRIAN U

Farms Associated with Operator:

3926, 5979

ARC/PLC G/I/F Eligibility: Eligible

CRP Contract Number(s): None

Farmland	Cropland	DCP Cropland	WBP	WRP	EWP	CRP Cropland	GRP	Farm Status	Number of Tracts
74.41	61.93	61.93	0.0	0.0	0.0	0.0	0.0	Active	1
State Conservation	Other Conservation	Effective DCP Cropland	Double Cropped	MPL/FWP		ative Sod			
0.0	0.0	61.93	0.0	0.0		0.0			
				ARC/PLO	;				
PR 1 40									

ARC/PLC						
PLC	ARC-CO	ARC-IC	PLC-Default	ARC-CO-Default	ARC-IC-Default	
NONE	CORN, SOYBN	NONE	NONE	NONE	NONE	
Crop	Base Acreage	PLC Yield	CCC-505 CRP Reduction	HIP		
CORN	45.8	129	0.00	0		
SOYBEANS	16.1	44	0.00	0		
Total Base Acres:	61.9					

Tract Number: 158

Description | 24 ESW 7 96 52

FSA Physical Location :

Turner, SD

ANSI Physical Location: Turner, SD

BIA Range Unit Number:

*HEL Status: NHEL: no agricultural commodity planted on undetermined fields

Wetland Status:

Tract does not contain a wetland

WL Violations: None

Farmland	Cropland	DCP Cropland	WBP	WRP	EWP	CRP Cropland	GRP
74.41	61.93	61.93	0.0	0.0	0.0	0.0	0.0
State Conservation	Other Conservation	Effective DCP Cropland		Double Cropped	MPL/FWP	Native Sod	
0.0	0.0	61.93		0.0	0.0	0.0	

Сгор	Base Acreage	PLC Yield	CCC-505 CRP Reduction
CORN	45.8	129	0.00
SOYBEANS	16.1	44	0.00

Total Base Acres:

61.9

Owners: HYBERTSON, HARRIET

Turner County, South Dakota



Common Land Unit

Non-Cropland Cropland

2022 Program Year Map Created February 09, 2022

Wetland Determination Identifiers

PLSS

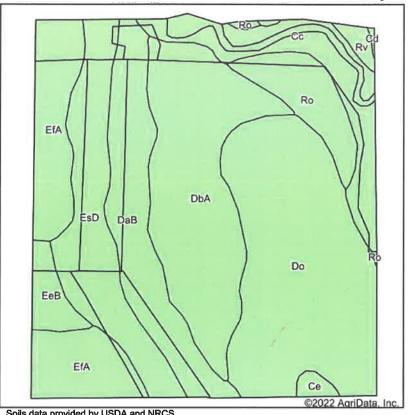
- Restricted Use
- **Limited Restrictions**
- **Exempt from Conservation Compliance Provisions**

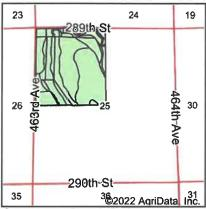
25-97N-52W-Turner

Farm 1805

United States Department of Agriculture (USDA) Farm Service Agency (FSA) maps are for FSA Program administration only. This map does not represent a legal survey or reflect actual ownership; rather it depicts the information provided directly from the producer and/or National Agricultural Imagery Program (NAIP) imagery. The producer accepts the data as is and assumes all risks associated with its use. USDA-FSA assumes no responsibility for actual or consequential damage incurred as a result of any user's reliance on this data outside FSA Programs. Wetland identifiers do not represent the size, shape, or specific determination of the area. Refer to your original determination (CPA-026 and attached maps) for exact boundaries and determinations or contact USDA Natural Resources Conservation Service (NRCS).

Soils Map





State: South Dakota

County: Turner Location: 25-97N-52W

Township: **Turner**Acres: **146.62**Date: **3/25/2022**








SUIIS	aata provided by USDA and NRCS.		o Agribata,		S S
Are	a Symbol: SD125, Soil Area Version: 23				
Code	Soil Description ·	Acres	Percent of field	Non-Irr Class *c	Productivity Index
Do	Dimo clay loam	38.70	26.4%	lls	72
DbA	Davis loam, sandy substratum, 0 to 2 percent slopes	28.88	19.7%	lis	66
EsD	Ethan-Betts loams, 9 to 15 percent slopes	18.10	12.3%	Vie	30
EfA	Egan-Trent silty clay loams, 0 to 2 percent slopes	17.49	11.9%	ls	92
DaB	Davis loam, 2 to 6 percent slopes	17.48	11.9%	lle	81
Сс	Bon loam, channeled, 0 to 2 percent slopes, frequently flooded	12.78	8.7%	VIw	34
Ro	Bon loam, 0 to 2 percent slopes, rarely flooded	7.67	5.2%	llc	84
EeB	Egan-Ethan complex, 2 to 6 percent slopes	3.34	2.3%	lle	77
Rv	Roxbury variant silt loam	1.15	0.8%	lw	86
Се	Clamo clay, gravelly substratum	0.92	0.6%	IVw	61
Cd	Clamo silty clay	0.11	0.1%	IVw	62
		W	eighted Average	2.73	66.6

^{*}c: Using Capabilities Class Dominant Condition Aggregation Method



FARM: 1805

South Dakota

U.S. Department of Agriculture

Prepared: 3/7/22 4:16 PM

Turner

Farm Service Agency

Crop Year: 2022

Report ID: FSA-156EZ

Abbreviated 156 Farm Record

Page: 1 of 2

DISCLAIMER: This is data extracted from the web farm database. Because of potential messaging failures in MIDAS, this data is not guaranteed to be an accurate and complete representation of data contained in the LNDAS system, which is the system of record for Farm Records.

Operator Name

Farm Identifier

BUSEMAN, AARON LEE

Farms Associated with Operator:

9198, 9573

ARC/PLC G/I/F Eligibility: Eligible

CRP Contract Number(s): None

Farmland	Cropland	DCP Cropland	WBP	WRP	EWP	CRP Cropland	GRP	Farm Status	Number of Tracts
146.62	127.94	127.94	0.0	0.0	0.0	0.0	0.0	Active	1
State Conservation	Other Conservation	Effective DCP Cropland	Double Cropped	MPL/FWP		ative God			
0.0	0.0	127.94	0.0	0.0	0.0		.0		
				ARC/PLO	;				
PLO		ARC-CO	ARC-	IC	PLC-De	fault	ARC-CO-Defat	alt	ARC-IC-Default
NON	E	NONE	CORN, S	ORN, SOYBN		ΙE	NONE		NONE

Сгор	Base . Acreage	PLC Yield	CCC-505 CRP Reduction
CORN	54.12	106	0.00
SOYBEANS	53.38	33	0.00
Total Base Acres:	107.5		

Tract Number: 6115

Description NW 25 97 52

FSA Physical Location:

Turner, SD

ANSI Physical Location: Turner, SD

BIA Range Unit Number:

HEL Status: HEL: conservation system is being actively applied

Recon Number

Wetland Status:

Tract contains a wetland or farmed wetland

2008- 38

WL Violations: None

						CRP	
Farmland	Cropland	DCP Cropland	WBP	WRP	EWP	Cropland	GRP
146.62	127.94	127.94	0.0	0.0	0.0	0.0	0.0
State Conservation	Other Conservation	Effective DCP Cropland	Double Cropped		MPL/FWP	Native Sod	
0.0	0.0	127.94	0.0		0.0	0.0	

Crop	Base Acreage	PLC Yield	CCC-505 CRP Reduction
CORN	54.12	106	0.00
SOYBEANS	53.38	33	0.00

Total Base Acres:

107.5

Owners: HYBERTSON, HARRIET

LAND RENT INFORMATION

TRACT 1 – 72 ACRES – CENTERVILLE TOWNSHIP

2022 RENTAL CONTRACT

- TENANT BRIAN BJERKAAS
- RENT: 57 ACRES X \$185/ACRE = \$10,540
- RENT PAYMENTS: \$5,270 on 4/1/22 & \$5,270 on 11/1/22
- NEW BUYER TO RECEIVE 100% of 2022 RENT
 - SELLER WILL CREDIT THE FIRST HALF RENT AT CLOSING
- CONTRACT EXPIRATION: 12/31/2022

TRACT 2 – 147 ACRES – TURNER TOWNSHIP

2022 RENTAL CONTRACT

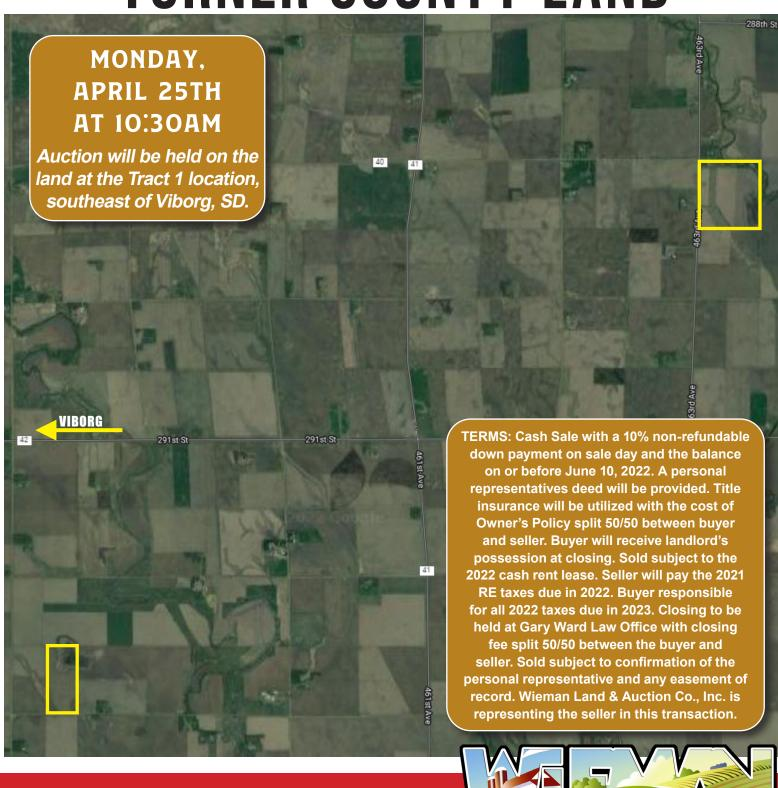
- TENANT AARON BUSEMAN
- RENT: CROPLAND 102 ACRES X \$190/ACRE = \$19,380

GRASSLAND – 20 ACRES X \$130/ACRE = \$2,600

TOTAL RENT \$21,980

- RENT PAYMENTS: \$10,990 on 4/1/22 & \$10,990 on 11/1/22
- NEW BUYER TO RECEIVE 100% of 2022 RENT
 - **O SELLER WILL CREDIT THE FIRST HALF RENT AT CLOSING**
- CONTRACT EXPIRATION: 12/31/2022

219 ACRES TURNER COUNTY LAND



"We Sell The Earth And Everything On It!"
800.251.3111 | Marion, SD | WiemanAuction.com
Wieman Land & Auction Inc., 44628 SD HWY 44, Marion SD 57043